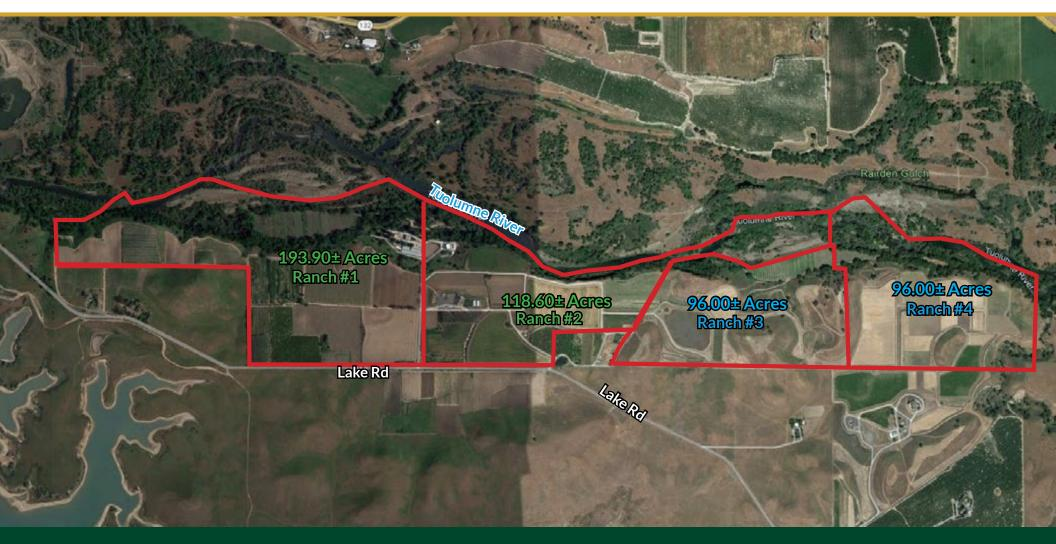
3 Separate Ranches Stanislaus County, CA

RANCHES 1 AND 2 312.50± ACRES

RANCH 3 96.00± ACRES

RANCH 4 96.00± ACRES



Ranches 1 & 2 - 312.50± Acres Ranch 3 - 96± Acres Ranch 4 - 96± Acres Manager's Home on Ranch 1



Offices Serving The Central Valley

FRESNO

7480 N. Palm Ave, Ste 101 Fresno, CA 93711 559.432.6200 VISALIA

3447 S. Demaree Street Visalia, CA 93277 559.732.7300 **BAKERSFIELD**

4900 California Ave., #210B Bakersfield , CA 93309 661.334.2777 www.pearsonrealty.com

Exclusively Presented by:



3 Separate Ranches Stanislaus County, CA



PROPERTY INFORMATION

DESCRIPTION

Total of $504.50\pm$ acres comprised of Ranches 1&2 (312.50 \pm acres), Ranch 3 (96 \pm acres) and Ranch 4 (96 \pm acres). To be sold as 3 separate ranches: Ranches 1&2 together, Ranch 3 and Ranch 4.

LOCATION

North of Lake Road and bordered on the north by the Tuolumne River.

LEGAL

Stanislaus County APN's:

Ranch 1: 008-020-016-000 (193.90± acs.);

Ranch 2: 008-021-025-000 (118.60± acs.)

Ranch 3: 008-021-023-000 (96± acs.);

Ranch 4: 008-021-024-000 (96± acs)

Office address: 23979 Lake Road, La Grange, CA 95329-9505)

Zoning: A-2-40 (General Ag)

PLANTINGS

Plantings consist of almonds, walnuts, pecans, treefruit along with seed orchards, pecan rootstock-budded. Portion of open land.

WATER

Eastside Water District. For information: Kareneastsidewater@att.net East Turlock Subbasin GSA.

Portions of Ranches 1 and 2 have Riparian/Patent water rights on the Tuolumne River. Ranch 4, APN 008-021-024-000, has full Riparian/Patent water rights.

Ranch 1: (1) 15 HP Submersible pump

Ranch 2: (1) 75 HP variable speed drive pump

Ranch 3: (1) 125 HP variable speed drive pump

Note: Buyers to research and confirm Riparian status during due diligence.

SOILS

See soils maps included.

BUILDINGS (RANCHES 1 & 2)

(3) steel buildings: $11,200\pm$ sq. ft., 40' x 280'; $4,000\pm$ sq. ft., 40' x 100' and

3,200± sq. ft., 40' x 80'

Mobile home offices

Managers home

Concrete building housing restrooms

Several outbuildings for equipment repair

Portable cold storage

Cold storage, 20' x 40'

Equipment list available upon request

MINING

Owners previously obtained a surface mining permit which has since expired. Surface mining permit located on Ranch 1.

PRICE/TERMS

Ranches 1 and 2 - \$10,000,000

Nursery rootstock and inventory negotiable.

Buyer to reimburse Seller for cultural costs toward the 2024 crop.

Ranch 3 - \$2,500,000

Access to be determined.

Pump and well share agreement with Ranch 4.

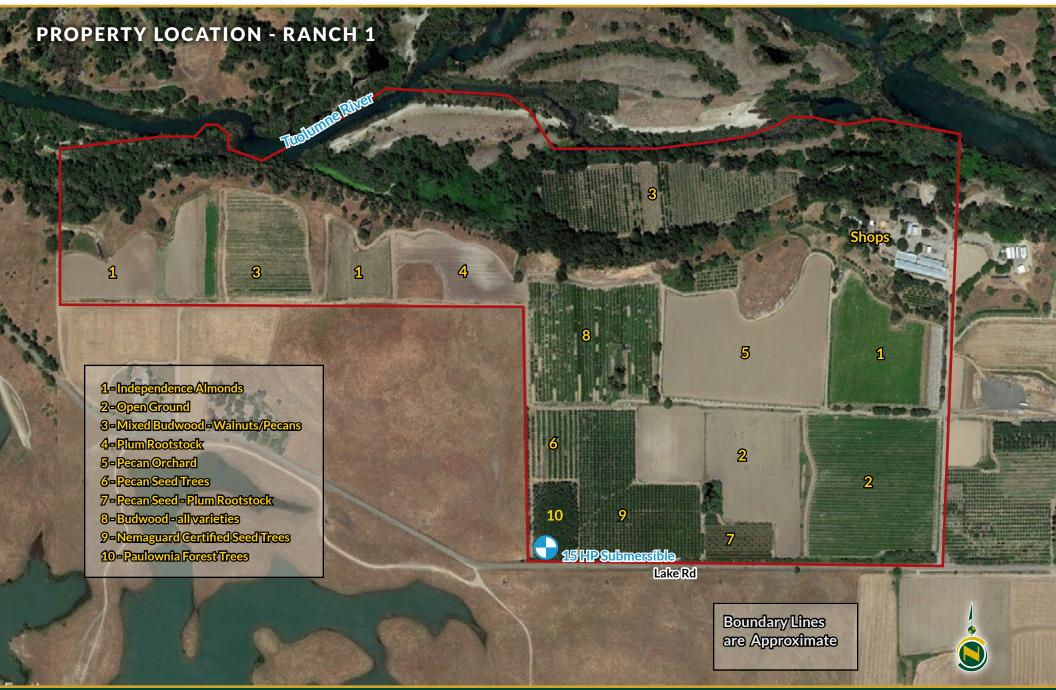
Ranch 4 - \$2,800,000

Access to be determined

Pump and well share agreement with Ranch 3.

3 Separate Ranches Stanislaus County, CA

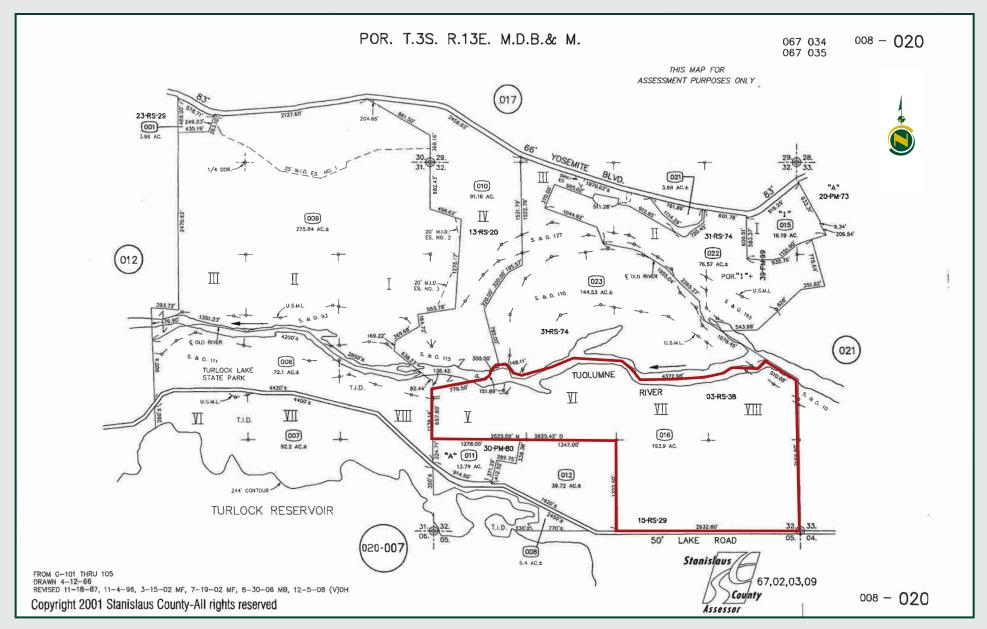




3 Separate Ranches Stanislaus County, CA

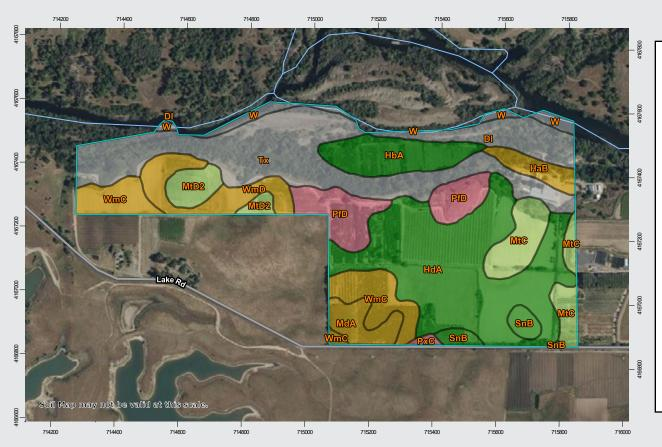


PARCEL MAP - RANCH 1 - APN: 008-020-016-000



3 Separate Ranches Stanislaus County, CA



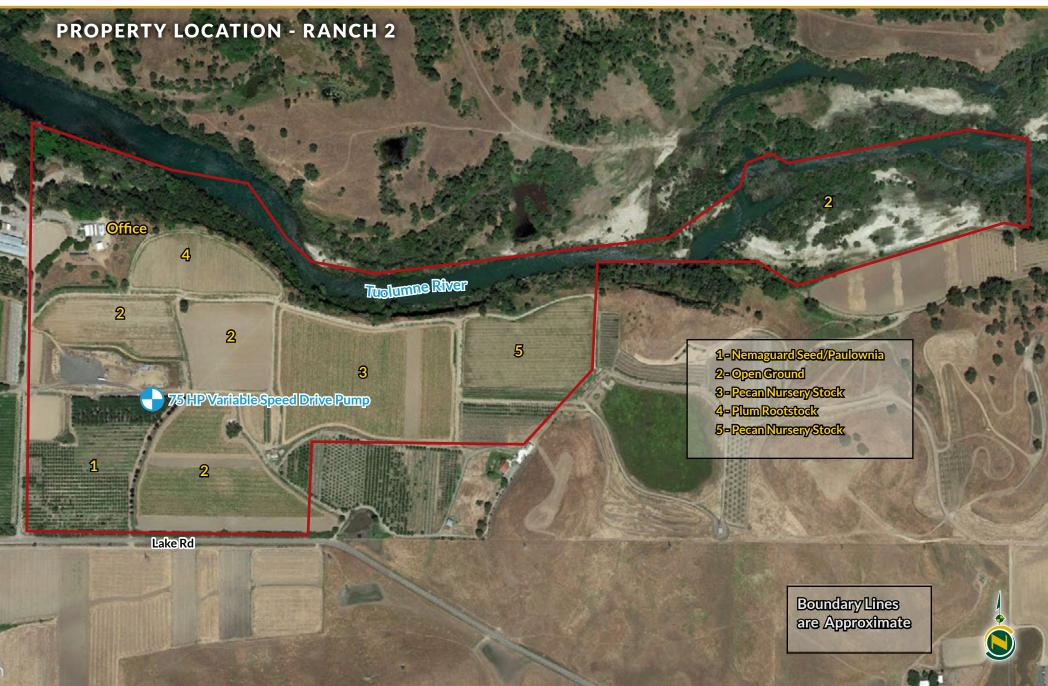


California Revised Storie Index (CA)		
Map unit symbol	Map unit name	
HdA	Hanford sandy loam, 0-3% slopes	
Tx	Terrace escarpments	
WmC	Whitney sandy loams, 8-15% slopes	
PID	Pentz loam, 8-30% slopes	
MtC	Montpellier coarse sandy loam, 8-15% slopes	
HbA	Hanford fine sandy loam, 0-3% slopes	
DI	Dredge and mine tailings	
WmD	Whitney sandy loams, 15-30% slopes	
MD2	Montpellier coarse sandy loam, 15-30% slopes, eroded	
MdA	Madera sandy loam, 0-2% slopes	
W	Water	
HaB	Toomes rocky loam, 0-8% slopes	
SnB	Snelling sandy loam, 3-8% slopes	
PxC	Peters-Pentz complex, 8-15% slopes	



3 Separate Ranches Stanislaus County, CA

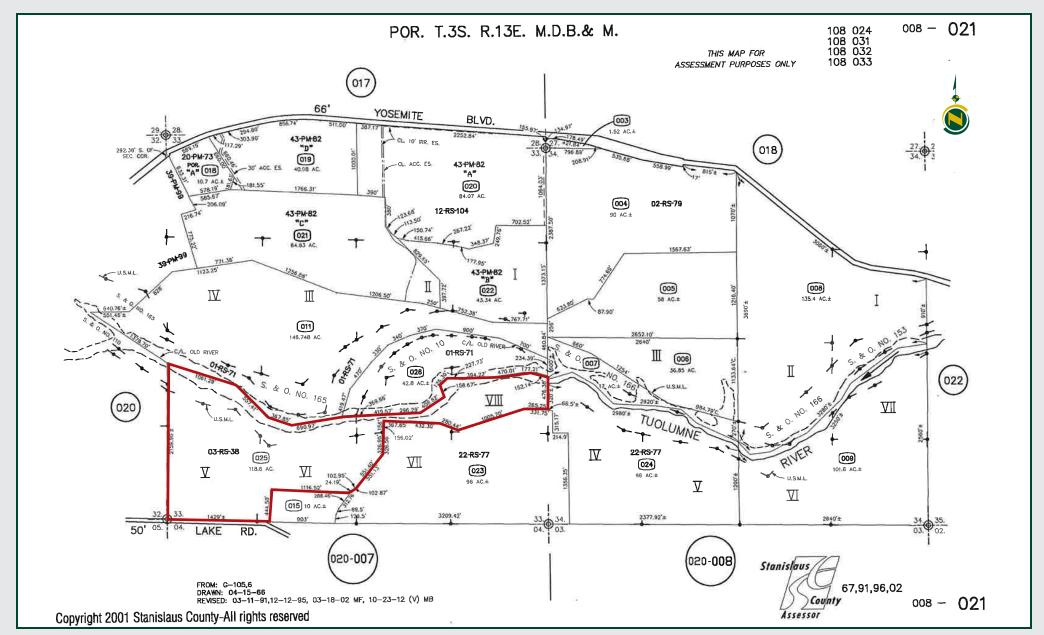




3 Separate Ranches Stanislaus County, CA

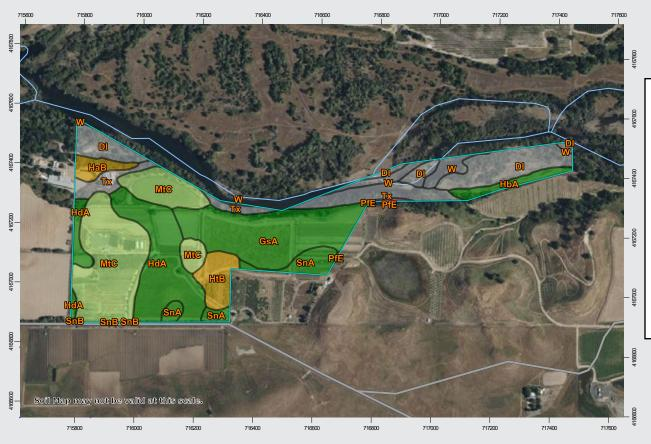


PARCEL MAP - RANCH 2 - APN: 008-021-025-000



3 Separate Ranches Stanislaus County, CA





California Revised Storie Index (CA)		
Map unit symbol	Map unit name	
GsA	Greenfield sandy loam, 0-3% slopes	
MtC	Montpellier coarse sandy loam, 8-15% slopes	
HdA	Hanford sandy loam, 0-3% slopes	
DI	Dredge and mine tailings	
Tx	Terrace escarpments	
SnA	Snelling sandy loam, 0-3% slopes	
HtB	Hopeton clay loam, 3-8% slopes	
HaB	Toomes rocky loam, 0-8% slopes	
SnB	Snelling sandy loam, 3-8% slopes	





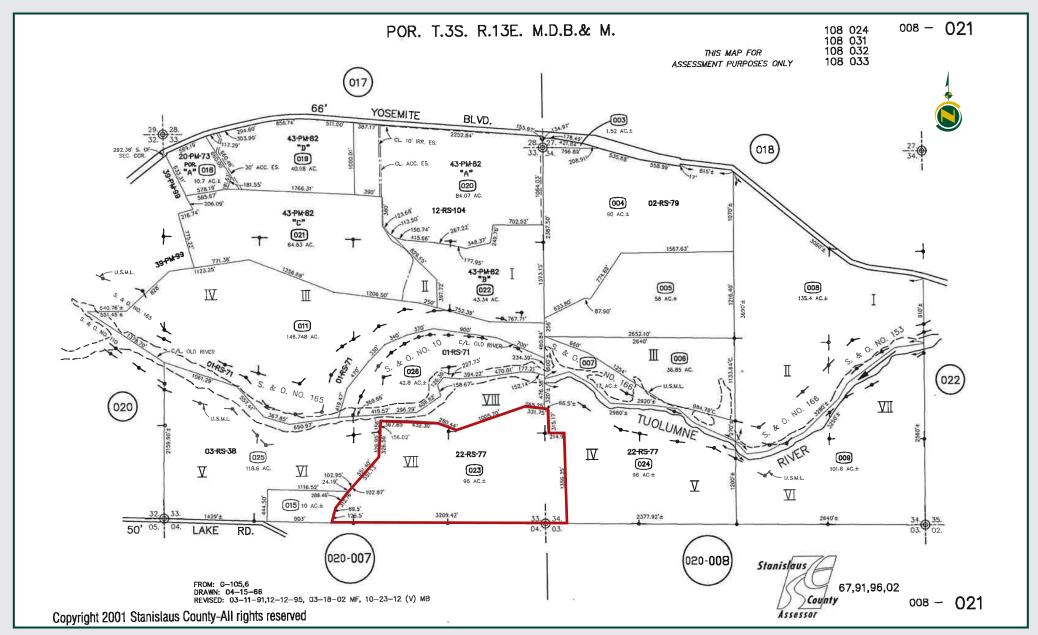




3 Separate Ranches Stanislaus County, CA

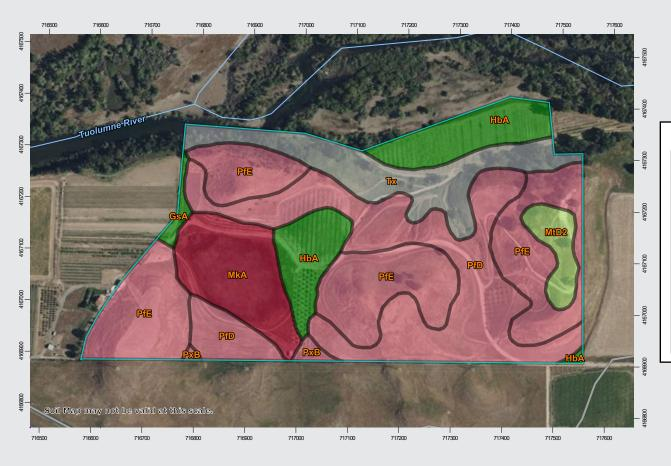


PARCEL MAP - RANCH 3 - APN: 008-021-023-000



3 Separate Ranches Stanislaus County, CA



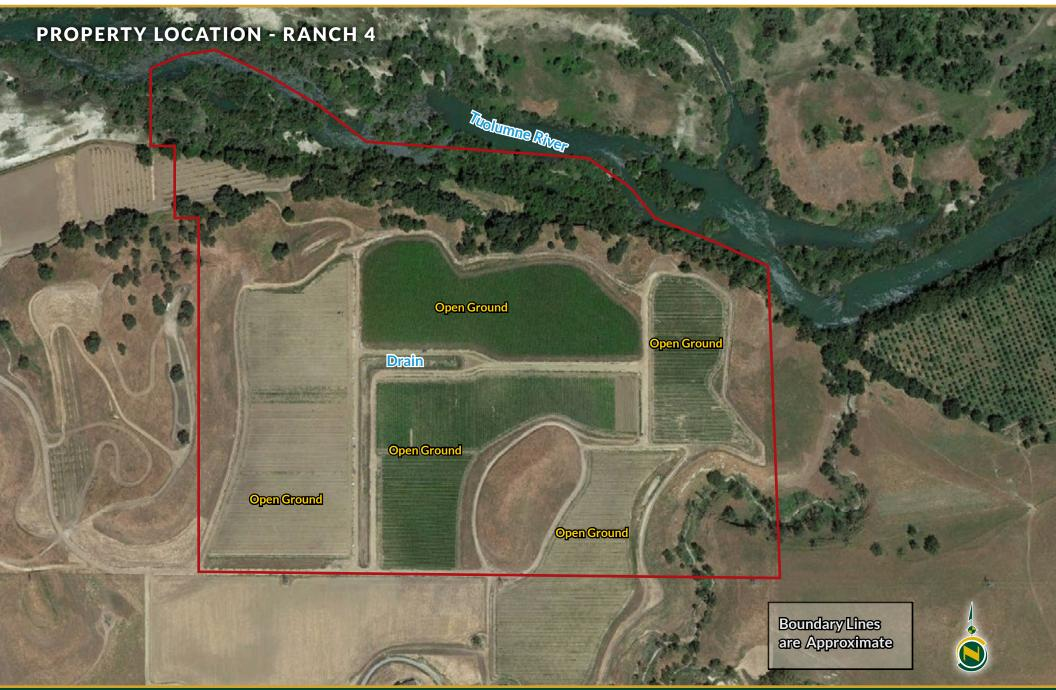


California Revised Storie Index (CA)		
Map unit symbol	Map unit name	
PfE	Pentz loam, 30-45% slopes	
PfD	Pentz loam, 8-30% slopes	
Tx	Terrace escarpments	
HbA	Hanford fine sandy loam, 0-3% slopes	
MkA	Meikle clay, 0-1% slopes	
MtD2	Montpellier coarse sandy loam, 15-30% slopes, eroded	
GsA	Greenfield sandy loam, 0-3% slopes	
PxB	Peters-Pentz complex, 0-8% slopes	



3 Separate Ranches Stanislaus County, CA

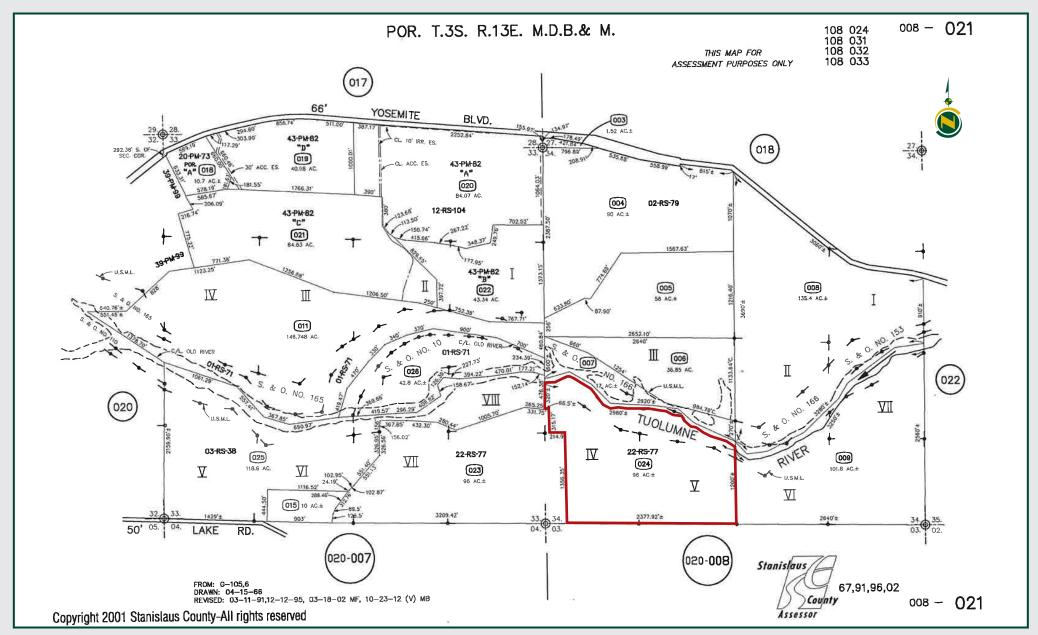




3 Separate Ranches Stanislaus County, CA

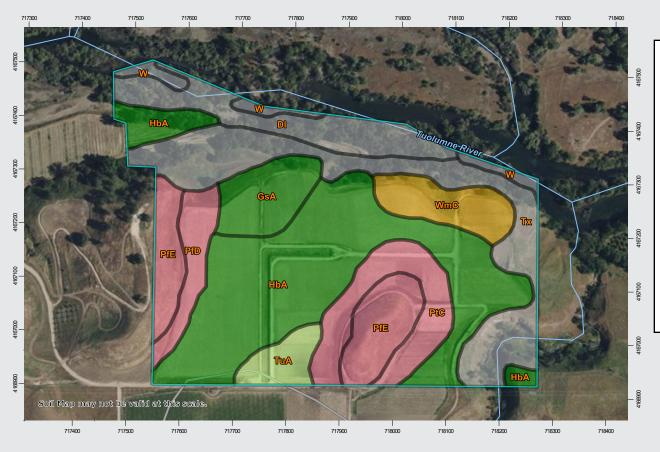


PARCEL MAP - RANCH 4 - APN: 008-021-024-000



3 Separate Ranches Stanislaus County, CA





California Revised Storie Index (CA)		
Map unit symbol	Map unit name	
HbA	Hanford sandy loam, 0-3% slopes	
Tx	Terrace escarpments	
WmC	Whitney sandy loams, 8-15% slopes	
PfE	Pentz loam, 30-45% slopes	
DI	Dredge and mine tailings	
PtC	Peters clay, 8-15% slopes	
GsA	Greenfield sandy loam, 0-3% slopes	
WmC	Whitney sandy loams, 8-15% slopes	
PfD	Pentz loam, 8-30% slopes	
TuA	Tujunga loamy sand, 0-3% slopes	
W	Water	



3 Separate Ranches Stanislaus County, CA



PROPERTY PHOTOS









3 Separate Ranches Stanislaus County, CA







Offices Serving The Central Valley

FRESNO

7480 N. Palm Ave, Ste 101 Fresno, CA 93711 559.432.6200

VISALIA

3447 S. Demaree Street Visalia, CA 93277 559.732.7300

BAKERSFIELD

4900 California Ave., #210B Bakersfield , CA 93309 661.334.2777



GET IT ON

Water Disclosure: The Sustainable
Groundwater Management Act (SGMA) was
passed in 2014, requiring groundwater basins
to be sustainable by 2040. SGMA requires a
Groundwater Sustainability Plan (GSP) by 2020.
SGMA may limit the amount of well water that
may be pumped from underground aquifers.
Buyers and tenants to a real estate transaction
should consult with their own water attorney;
hydrologist; geologist; civil engineer; or other

environmental professional.

Additional information is available at:
California Department of Water Resources
Sustainable Groundwater Management Act
Portal - https://sgma.water.ca.gov/portal/
Telephone Number: (916) 653-5791

Policy on cooperation: All real estate
licensees are invited to offer this property
to prospective buyers. Do not offer to other
agents without prior approval.



