GOULARTE FARMS ALMONDS Fresno County, California 120.00± Acres





• Liberty W. D. • Irrigation Pump & Well • Metal Shop • Rental House



Offices Serving The Central Valley

 FRESNO
 VISALIA

 7480 N. Palm Ave, Ste 101
 3447 S. Demaree Street

 Fresno, CA 93711
 Visalia, CA 93277

 559.432.6200
 559.732.7300

BAKERSFIELD 4900 California Ave., #210B Bakersfield , CA 93309 661.334.2777

www.pearsonrealty.com

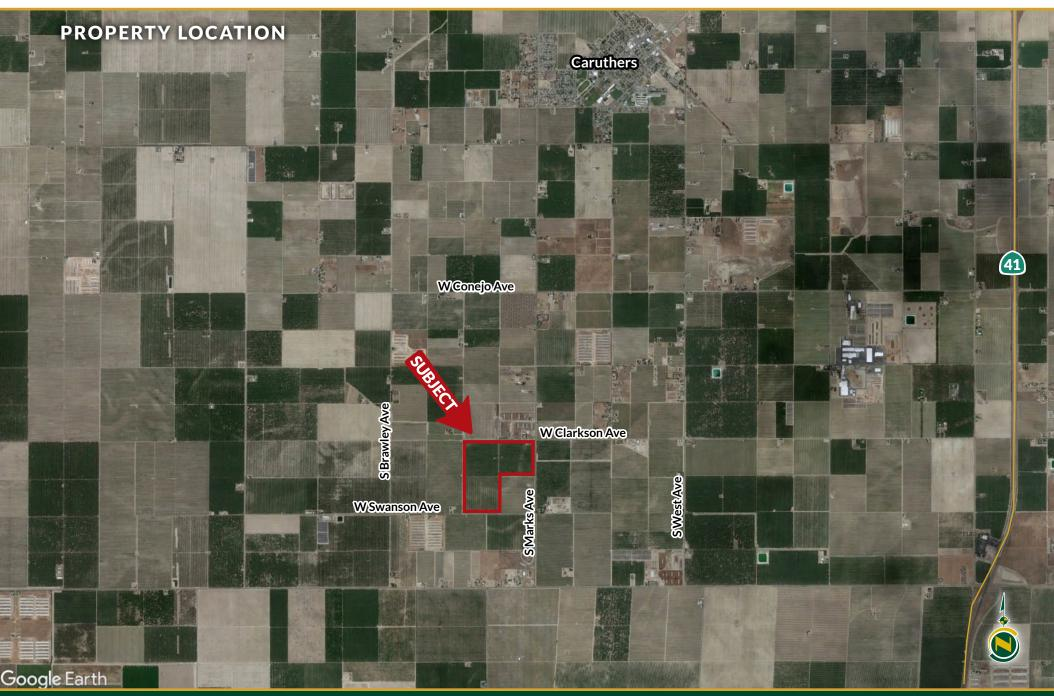
Exclusively Presented by:



All information contained herein is deemed reliable but not guaranteed by seller nor broker and should be independently verified by potential buyers. We assume no liability for errors or omissions. CA DRE #00020875

120.00± Acres Fresno County, CA





120.00± Acres Fresno County, CA



PROPERTY INFORMATION

DESCRIPTION

A great opportunity to acquire 120± of almonds in the desirable Caruthers farming area.

LOCATION

120± acre Clarkson Avenue almonds located on the southwest corner of Clarkson and Marks Avenues.

LEGAL

Fresno County APN's: 041-240-09s, 20.00± Acs. 041-240-10s, 20.00± Acs. 041-240-12s, 74.15± Acs. 041-240-21s, 5.85± Acs. Located in a portion of Section 36, T16S, R19E, M.D.B.&M.

ZONING

Zoned AE-20.

PLANTINGS

WATER

The property is in Liberty Water District, part of the North Fork Kings GSA. No shares are owned by Seller, however excess water can be available for purchase during flood years. There is a 200 HP turbine pump & well and filter station. The orchard is irrigated by dual line drip system.

SOILS

Please refer to soils map included.

BUILDINGS

There is a 988± square foot rental house built in 1920 that is currently occupied (16027 S. Marks Ave, Caruthers, CA 93609), along with a newer 1,800± square foot metal shop.

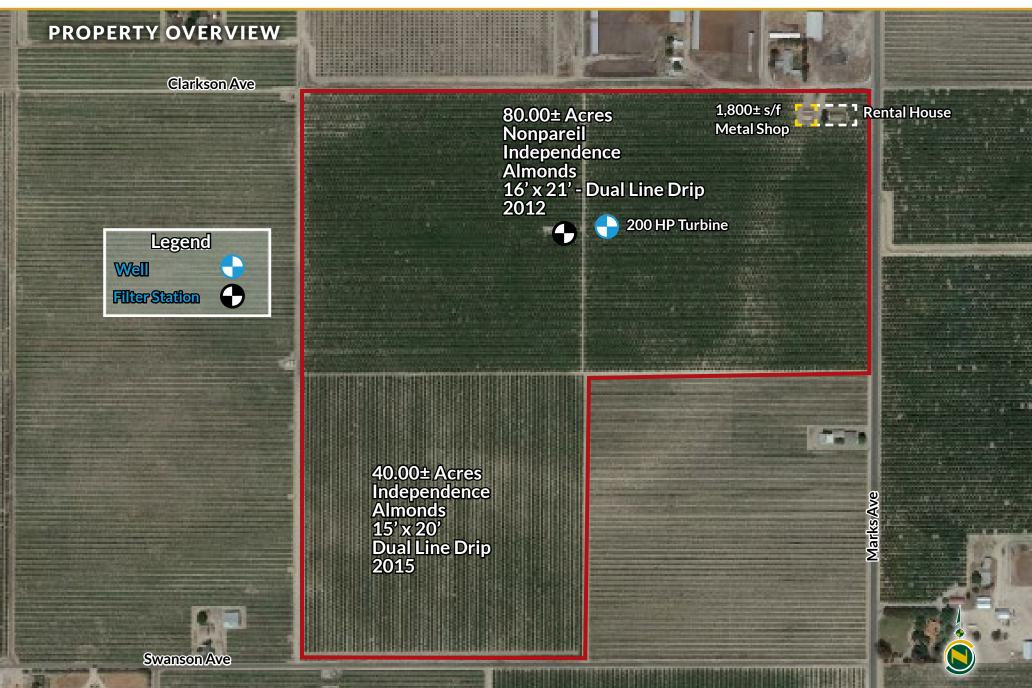
PRICE/TERMS

\$2,724,000 (\$22,700/ac) cash at the close of escrow. Buyer to reimburse Seller for cultural costs toward the 2024 crop.

APN	ACRES	WATER DISTRICT	CROP	VARIETY	PLANTED	ZONING	WILLIAMSON ACT
041-240-09s	20.00±	L.W.D	Almonds	IND	2015	AE-20	Yes
041-240-10s	20.00±	L.W.D.	Almonds	IND	2015	AE-20	Yes
041-240-12s	74.15±	L.W.D.	Almonds	NP/IND	2012	AE-20	No
041-240-21s	5.85±	L.W.D.	Almonds	NP/IND	2012	AE-20	No

120.00± Acres Fresno County, CA





SOILS MAP

_

one loculation this call it.

120.00± Acres

Fresno County, CA

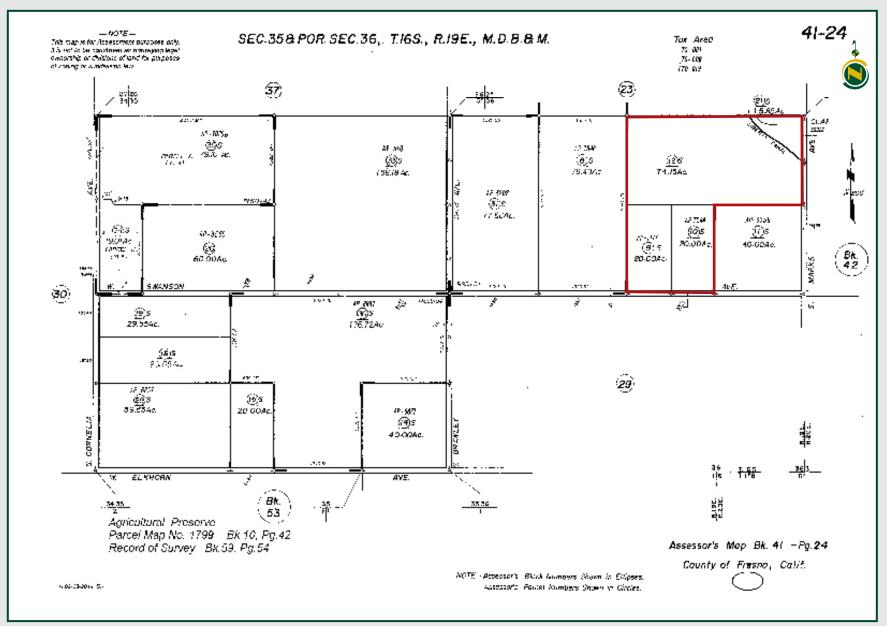
California Revised Storie Index (CA)							
Map unit symbol	Map unit name	Rating					
CfA	Calhi loamy sand, 0-3% slopes	Grade 2 - Good					
Hsm	Hesperia sandy loam, deep	Grade 1 - Excellent					
DhA	Delhi loamy sand, 0-3% slopes, MLRA 17	Grade 2 - Good					



120.00± Acres Fresno County, CA



PARCEL MAP



120.00± Acres Fresno County, CA



PROPERTY PHOTOS



120.00± Acres Fresno County, CA





Offices Serving The Central Valley

FRESNO 7480 N. Palm Ave, Ste 101 Fresno, CA 93711 559.432.6200 **VISALIA** 3447 S. Demaree Street Visalia, CA 93277 559.732.7300 **BAKERSFIELD** 4900 California Ave., #210B Bakersfield, CA 93309 661.334.2777





Download Our Mobile App!





Water Disclosure: The Sustainable

Groundwater Management Act (SGMA) was passed in 2014, requiring groundwater basins to be sustainable by 2040. SGMA requires a Groundwater Sustainability Plan (GSP) by 2020. SGMA may limit the amount of well water that may be pumped from underground aquifers. Buyers and tenants to a real estate transaction should consult with their own water attorney; hydrologist; geologist; civil engineer; or other environmental professional. Additional information is available at: California Department of Water Resources Sustainable Groundwater Management Act Portal - https://sgma.water.ca.gov/portal/ Telephone Number: (916) 653-5791 Policy on cooperation: All real estate licensees are invited to offer this property to prospective buyers. Do not offer to other agents without prior approval.